

THE PENNSYLVANIAN GEOLOGY OF SOUTH-CENTRAL IOWA

edited by Thomas Marshall and Chad Fields



Geological Society of Iowa

Guidebook 86



Cover Photograph

The cover photograph shows the Pennsylvanian succession exposed along the south high wall at Thayer Quarry, Union County. The annotated photo above displays the stratigraphy at the quarry, with formation names labeled in uppercase and member names labeled in title case. Photo by Brian Witzke.

THE PENNSYLVANIAN GEOLOGY OF SOUTH-CENTRAL IOWA

edited by:

Thomas Marshall Iowa Geological & Water Survey Iowa Dept. Natural Resources Iowa City, IA 52242-1319 thomas.marshall@dnr.iowa.gov Chad L. Fields Iowa Geological & Water Survey Iowa Dept. Natural Resources Iowa City, IA 52242-1319 <u>chad.fields@dnr.iowa.gov</u>

with contributions by:

Raymond R. Anderson Iowa Geological & Water Survey Iowa Dept. Natural Resources Iowa City, IA 52242-1319

Iowa City, IA 52242-1319 raymond.anderson@dnr.iowa.gov

Thomas R. Marshall Iowa Geological & Water Survey Iowa Dept. Natural Resources Iowa City, IA 52242-1319 thomas.marshall@dnr.iowa.gov John P. Pope

Northwest Missouri State University Department of Geology/Geography 800 University Drive Maryville, MO 64468-6001 jppope@nwmissouri.edu

Brian J. Witzke Iowa Geological & Water Survey Iowa Dept. Natural Resources Iowa City, IA 52242-1319 brian.witzke@dnr.iowa.gov

Charles C. Monson Iowa Geological & Water Survey Iowa Dept. Natural Resources Iowa City, IA 52242-1319 charles.monson@dnr.iowa.gov

April 17, 2010 Geological Society of Iowa Guidebook 86

This and other Geological Society of Iowa guidebooks may be downloaded as pdf files, or printed copies may be ordered from the GSI webpage at: <u>www.iowageology.org</u>

TABLE OF CONTENTS

Introduction to the Pennsylvanian Geology of South-Central Iowa
by Raymond R. Anderson1
Pennsylvanian Geology of Decatur City and Thayer Quarries
by John P. Pope and Thomas R. Marshall
Paleontology and Paleoecology of the Pennsylvanian in South-Central Iowa
by Charles C. Monson27
Pleistocene Geology in Decatur and Union Counties, South-Central Iowa
by Brian J. Witzke

INTRODUCTION TO THE PENNSYLVANIAN GEOLOGY OF SOUTH-CENTRAL IOWA

Raymond R. Anderson Iowa Geological Survey Iowa City, Iowa 52242-1319 Raymond.Anderson@dnr.iowa.gov



Figure 1. Photograph (from left to right) of quarry operator Greg Schildberg, and John Pope (Northwest Missouri State University) and Iowa Geological & Water Survey Geologists Tom Marshall, Jason Vogelgesang, and Charles Monson in the Decatur City Quarry. photograph by field trip leader Brian Witzke

INTRODUCTION

The 2010 Geological Society of Iowa spring field trip will examine the Pennsylvanian Geology in South-Central Iowa, specifically in and around Decatur County. We will be visiting two quarries operated by Schildberg Construction Company, Inc., headquartered in Greenfield, Iowa. Our field trip will have perhaps the most knowledgeable group of Iowa Pennsylvanian geologists ever assembled, including Dr. Phil Heckel (University of Iowa), and Drs. Brian Witzke and Tom Marshall (Iowa Geological and Water Survey). If these guys can't answer your question about the Pennsylvanian geology of Iowa, it is doubtful that anyone can. We will also have assistance from IGWS paleontologist Charles Monson, and we hope to be joined by geologist and Schildberg Construction Co vice president Greg Schildberg, who we thank for graciously providing us access to their quarries and assisting us in the planning of this field trip. Greg knows the geology of these quarries very well, plus he will be able to discuss the practical and economic aspects of operating a limestone quarry in the Pennsylvanian of Iowa.

PENNSYLVANIAN

This field trip will concentrate on the geology of the Pennsylvanian Bronson and Kansas City groups. The first article in this guidebook is a discussion of the Pennsylvanian stratigraphy of the Bronson and Kansas City Group, part of a comprehensive discussion of Iowa's Pennsylvanian stratigraphy prepared by John Pope to be included in an on-line Lexicon of Iowa Geology that is currently in preparation. Supplementary material and photographs were prepared by Tom Marshall, Brian Witzke, and Jason Vogelgesang. The second article is a discussion by Charles Monson of the fossils that we may see in these strata.

Our first stop will be at the Decatur City Quarry, located just off of Iowa Highway 2 west of the Decatur City exit on I-35. At this stop we will see rocks of the Pennsylvanian Bronson Group, including the Bethany Falls Limestone and Hushpuckney Shale members of the Swope Formation, the Galesburg Shale including the Davis City Coal Bed, and the Winterset Limestone and Stark Shale members of the Dennis Formation.

The second field trip stop will be about 15 miles northwest of the Decatur City Quarry at the Thayer Quarry, located in Union County just east of County Road P-64 about 5 miles south of Thayer. The Thayer Quarry exposes rocks of the upper Bronson and lower Kansas City groups, including the Galesburg Shale, Dennis, Cherryvale, Nellie Bly Shale, and Dewey formations (see front cover for photo of Thayer Quarry, and inside front cover for interpretations). These units include the Cement City, Westerville, and Winterset limestone members. We will spend extra time searching for fossils at stockpiles in the quarry. Fossils that can be collected are relatively abundant and include brachiopods, crinoids, bryozoans, bivalves, snails, and filled burrows.

PLEISTOCENE

This guidebook also included a brief discussion by Brian Witzke of the Pleistocene geology of the region, including an excellent exposure of glacially striated limestone discovered by Greg Schildberg and described by the authors while they were scouting exposures for this guidebook. Unfortunately, time constraints will not allow us an opportunity visit this exposure during this field trip, but the GPS coordinates of the site are listed, so after gaining permission from the land owner, you may be able to visit the site on your own at another time.

The loess-capped Pre-Illinoian glacial tills that bury bedrock in most areas of southern Iowa are also exposed in the Decatur City and Thayer quarries. If conditions are favorable we may have an opportunity to examine the Pleistocene section in one or both of these quarries. Of particular interest are exposures of a prominent sand and gravel unit in the Thayer Quarry. Known as the Aftonian Gravel, this unit has yielded numerous Pleistocene vertebrate fossils

ENJOY YOUR FIELD TRIP

<u>BUT</u>, while you are in the quarries it is of critical importance that you follow the directions of the field trip leaders. You need to wear your hard hats and eye protection at all times, and you are not allowed to get near the high walls. Winter freeze-thaw cycles have loosened rocks and there is a great danger of being severely injured by falling rocks. Please respect the rules of the Schildberg Construction Company, who graciously allowed us access to their quarries.

PENNSYLVANIAN GEOLOGY OF DECATUR CITY AND THAYER QUARRIES

John P. Pope¹ and Thomas R. Marshall²

¹Northwest Missouri State University Department of Geology/Geography 800 University Drive Maryville, MO 64468-6001 jppope@nwmissouri.edu

²Iowa Geological & Water Survey Iowa Dept. Natural Resources Iowa City, IA 52242-1319 thomas.marshall@dnr.iowa.gov

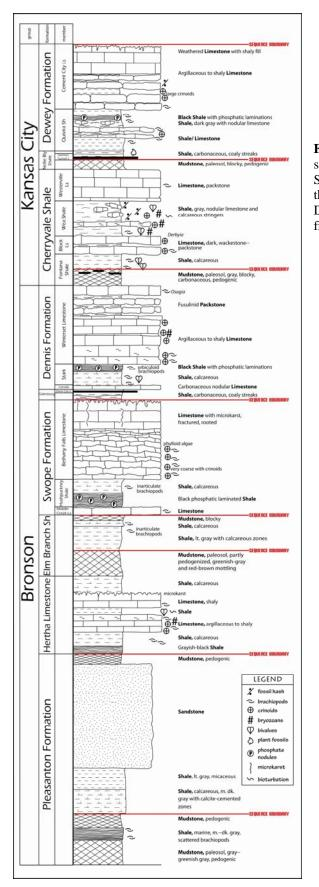
INTRODUCTION

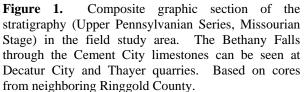
Strata visible in Decatur City and Thayer Quarries (Upper Pennsylvanian Series, Missourian Stage) constitute clayey shales, limestones, mudstones, and dark fissile shales of the Bronson Group (above Pleasanton Formation) to the Kansas City Group (top of Dewey Formation) (Figure 1). Unlike the lower and middle Pennsylvanian, coals and sandstones are less common, and marine lithofacies are predominant. Limestones and shales were deposited in repeated packages by cycles of marine transgression and regression across the region, known as cyclothems. The following information has been incorporated from Pope's 2009 unpublished manuscript.

THE MISSOURIAN STAGE IN IOWA

Keyes (1893) named the Missourian Stage for outcrops along the Missouri River in Missouri and Iowa, corresponding to the lower part of 'Upper Coal Measures' as defined by Broadhead (1873) and Winslow (1892). Jewett et al. (1968) placed the Missourian Stage into the Upper Pennsylvanian Series.

Keyes (1894) defined the Missourian Stage from above the Des Moines Series to the Cottonwood Limestone, and Kansas, Missouri, and Iowa geological surveys placed base of the Missourian at base of the Hertha Limestone. Moore (1932) redefined the Missourian from a shale between Exline and Hertha limestones to base of the Tonganoxie Sandstone in northeastern Kansas, essentially lower Missourian of Keyes, 1898. Landis and Van Eck (1965) recognized the base of the Chariton Conglomerate as base of the Missourian in Iowa. Heckel (1999), Heckel and others (1999), and Heckel and Watney (2002) placed the Desmoinesian/Missourian boundary at the base of the Exline Limestone of the Pleasanton Group of Kansas (Pleasanton Formation of Iowa), upon first appearance of the conodont *Idiognathodus eccentricus*. They placed the Missourian/Virgilian boundary within the Douglas Group, either at top of the Vinland Shale Member of the Stranger Formation or base of the Haskell Limestone Member of the Cass Limestone, upon first appearance of the conodont *Streptognathodus zethus*.





The Missourian Stage consists of the Stranger Formation of the Douglas Group; Lansing Group; Kansas City Group; and most of the Bronson Group. The Missourian overlies the Desmoinesian Stage of Middle Pennsylvanian Series and underlies Virgilian Stage of Upper Pennsylvanian Series (Figure 2). The thickness of the Missourian ranges from 500 ft (152 m) in Iowa to 650 ft (200 m) in Kansas.

Landis & Van Eck (1965)			Ravn and others (1984)			Pope (2008)					
Series	Group	Subgroup	Formation	Member	Group	Formation	Member	Stage	Group	Formation	Member bed
Virgilian	Douglas		Lawrence		Douglas	Lawrence		Virgilian	Douglas	Cass	Shoemaker Ls Little Pawnee Sh Haskell Ls
			Stranger	unnamed coal		Stranger	unnamed coal			Stranger	"middle-upper" latan Ls Weston Sh
			Stanton	South Bend		Stanton	South Bend			South Bend	Kitaki Ls Gretna Sh Little Kaw Ls
				Rock Lake Sh			Rock Lake Sh			Rock Lake Sh	Arbor Hill C
	Lansing		acceptor a differ	Stoner Ls Eudora Sh Captain Crk Ls	Lansing		Stoner Ls Eudora Sh Captain Crk Ls		Lansing	Stanton	Stoner Ls Eudora Sh Captain Crk Ls
			Vilas Sh			Vilas Sh	α (μη Ν. Η			Vilas Sh	
			Plattsburg	Spring Hill Ls Hickory Crk Sh Merriam Ls		Plattsburg	Spring Hill Ls Hickory Crk Sh Merriam Ls			Plattsburg	Spring Hill Ls Hickory Crk Sh Merriam Ls
			Bonner Springs Sh			Bonner Springs Sh			Kansas City	Lung Ch	Bonner Spgs Sh
	Kansas City	Zarah	Wyandotte	Farley Ls Island Crk Sh Argentine Ls Quindaro Sh Frisbie Ls		Wyandotte	Farley Ls Island Crk Sh Argentine Ls QuIndaro Sh Frisbie Ls			Lane Sh Wyandotte	Farley Ls Island Crk Sh Argentine Ls Quindaro Sh Frisbie Ls
			Lane Sh	FIISDle LS		Lane Sh	Frisble Ls			Liberty Memorial	FISDICES
		Linn	Iola	Raytown Ls Muncie Crk Sh Paola Ls	Kansas City	lola	Raytown Ls Muncie Crk Sh Paola Ls	ie Crk Sh ola Ls in City Ls nt City Ls nt City Ls vira Sh erville Ls ea Sh oxk Ls tana Sh terset Ls ark Sh		iola	Raytown Ls Muncie Crk Sh Paola Ls
c			Chanute Sh			Chanute Sh				Chanute Sh	
Missourian			Drum	Corbin City Ls Cement City Ls		Drum	Corbin City Ls Cement City Ls			Dewey	Cement City Ls
×			Quivira Sh			Cherryvale Sh	Quivira Sh				Quivira Sh Pammel Park Ls
										Nellie Bly Sh	Harmon Tunnel C
			Westerville Ls Cherryvale Sh	Wea Sh Block Ls Fontana Sh			Westerville Ls Wea Sh Block Ls Fontana Sh			Cherryvale Sh	Westerville Ls Wea Sh Block Ls Fontana Sh
		Bronson	Dennis	Winterset Ls Stark Sh Canville Ls		Dennis	Winterset Ls Stark Sh Canville Ls		Bronson	Dennis	Winterset Ls Stark Sh Canville Ls
			Galesburg Sh			Galesburg Sh				Galesburg Sh	Davis City C
			Swope	Bethany Falls Ls Hushpuckney Sh Middle Creek Ls		Swope	Bethany Falls Ls Hushpuckney Sh Middle Creek Ls			Swope	Bethany Falls Ls Hushpuckney Sh Middle Creek Ls
			Ladore Sh		son	Ladore Sh				Elm Branch Sh	
			Hertha		Bronson	Hertha	Sniabar Ls Mound City Sh			Hertha	Sniabar Ls Mound City Sh East Peru Ls
	Pleasanton						unnamed sh	ian		Pleasanton	Shale Hill Sh <i>Ovid C</i>
				Exline Ls Ovid C Chariton Congl		Pleasanton	Exline Ls unnamed sh				Exline Ls Hepler Sh Grain Vally C
Desmoinesian	Marmaton		Lenapah Ls	Cooper Crk Ls	Marmaton	Lost Branch	Cooper Crk Ls unnamed sh Sni Mills Ls	Desmoinesian	Marmaton	Lost Branch	Cooper Crk Ls Nuyaka Crk Sh Sni Mills Ls

Figure 2. Comparison of Missourian Stage (Bronson, Kansas City, Lansing, and Douglas Groups) Stratigraphy used in Iowa historically (Landis and Van Eck, 1965), most recently (Ravn and others (1984)), and new (Pope, 2008).

KANSAS CITY GROUP

Hinds (1912) referred to the interval from the Hertha Limestone to Argentine Limestone as Kansas City Limestone, but Broadhead (1868) used the term for a limestone that resembled the Kansas City oolite. Hinds and Greene (1915) raised the Kansas City to formational rank, and Moore (1936) raised it to group rank, including all strata between the Fontana and Bonner Springs. It was revised by Moore (1948) and Condra (1949) to include all strata from the base of the Hertha to the top of the Bonner Springs. Moore and others (1951) divided the Kansas City Group into three subgroups, in ascending order: Bronson, Linn, and Zarah, which are still used in Kansas (Heckel and Watney, 2002) and Missouri (Gentile and Thompson, 2004). In Iowa, Ravn and others (1984) raised the Bronson from subgroup to group status, and the Linn and Zarah are not recognized.

The Kansas City Group includes the succession between base of Fontana Shale Member of the Cherryvale Shale to top of Bonner Springs Shale Member of the Lane Shale, and it overlies the Bronson Group and underlies the Lansing Group. It is further divided into eight formations with sixteen members and one bed. The Kansas City Group is about 300 ft (90 m) thick in the type region of Kansas City, and thins to about 100-150 ft (30-45 m) in Iowa. A reference section for the Kansas City Group in Iowa has been designated by Pope (2009) as the 375.8-489.7 foot interval in the Bedford Quarry Hr-65 core (W-30816).

DEWEY FORMATION

(new name in Iowa, Pope, 2009)

The Dewey Formation was named by Ohern (1910) from exposures near Dewey in the old Dewey Portland Cement Company quarry, section 26, T. 27 N., R. 13 E., Washington County, Oklahoma.

Since 1947, the Dewey and Corbin City limestones have been considered members of the Drum Formation in southeast Kansas. In the Kansas City area, the Cement City Limestone correlated with the Drum, and Quivira Shale was the uppermost member of the Cherryvale Shale. The discovery of the Cement City Limestone Member and underlying Quivira Shale Member above the Drum Limestone in its type area in southeast Kansas led to the problem of what to call 'Drum' in the Kansas City area. The discovery of the Quivira Shale at the base of the type Dewey Formation in Oklahoma led its inclusion into the Dewey, below the Cement City Limestone Member. The Westerville Limestone was now the top of the Cherryvale Shale in the Kansas City area and northward, correlating with the Drum Limestone of southeastern Kansas, Watney and others (1989), Heckel (1992) and Heckel and Watney (2002). The Dewey Formation overlies the Nellie Bly Shale and underlies the Chanute Shale. In Iowa, the formation comprises three members in descending order: Cement City Limestone, Quivira Shale, and Pammel Park Limestone (Figure 3).

Pope (2009) designated a reference section in Iowa at exposures in a south-facing cutbank of Middle River, 1.1 miles (1.8 km) west of Pammel State Park in the NE-NE-SW section 17, T. 75 N., R. 28 W., Madison County, Iowa.

Cement City Limestone Member (reclassified)

Named by Hinds and Greene (1915) for Cement City, Jackson County, Missouri, Moore (1936) located the type section at the Lafarge Corporation quarry (formerly of the Missouri Portland Cement Company Sugar Creek plant), SE section 14, SW-SW section 13 and NE section 23, T. 50 N., R. 32 W. It overlies the Quivira Shale Member and underlies the Chanute Shale.



Figure 3. Overview of Dewey Formation, Nelly Bly Shale, and Cherryvale Shale at Thayer Quarry, Union County. The Cement City Member of Dewey Formation is visible as uppermost light-colored limestone in picture (just below drain pipe) and Quivira Shale Member as dark band just below Cement City. Pammel Park Limestone Member absent at Thayer. Nelly Bly is thin light-colored shale between Westerville and Quivira. The Westerville Limestone Member of the Cherryvale Shale is second light-colored limestone from top of high wall. The Wea Shale Member is thick dark gray shale in middle of picture. The Block Limestone Member is "double" limestone below base of Wea. The Fontana Shale Member is dark-colored shale underlain by light-colored shale between the Block and Winterset. The top of the Winterset Limestone Member of the Dennis Formation is visible above and along bottom edge of photograph.

The Cement City correlates with the Flat Creek Limestone of Illinois, the Cambridge-Nadine limestones of the Appalachian Basin and the Mid-Posideon Limestone of Texas.

Pope (2009) designated a reference section at exposures in a south-facing cutbank of Middle River, 1.1 miles (1.8 km) west of Pammel State Park in the NE-NE-SW section 17, T. 75 N., R. 28 W., Madison County, Iowa.

Quivira Shale Member (new name in Iowa, Pope, 2009)

The Quivira Shale Member was named by Moore (1931, 1932) and defined by Newell (1935). Moore (1936) located the type section at exposures near Quivira Lake, section 32, T. 11 S., R. 24 E., Johnson County, Kansas. In Iowa, the Quivira Shale Member overlies the Pammel Park Limestone Member (or Nellie Bly Shale if Pammel Park Limestone is absent) and underlies the Cement City Limestone Member.

Pope (2009) designated a reference section in Iowa at exposures in a south-facing cutbank of Middle River, 1.1 miles (1.8 km) west of Pammel State Park in the NE-NE-SW section 17, T. 75 N., R. 28 W., Madison County, Iowa.

Pammel Park Limestone Member (new name in Iowa, Pope, 2009)

The Pammel Park Limestone was named by Heckel and Pope (1992) for exposures in a south-facing cutbank of Middle River, 1.1 miles (1.8 km) west of Pammel State Park, NE-NE-SW section 17, T. 75 N., R. 28 W., Madison County, Iowa. Pammel Park was named after Louis Pammel, botany professor at Iowa State College, Ames. Outside of Pammel State Park, the limestone is present in several outcrops and cores in Iowa and Missouri but rarely occurs as lenticular limestone in outcrops in Kansas. In Iowa, the Pammel Park Limestone Member, where present, overlies the Nellie Bly Shale and underlies the Quivira Shale Member. While the Pammel Park Limestone Member is absent in Thayer Quarry, an equivalent gray fossiliferous shale is present above the Harmon Tunnel Coal.

Pope (2009) designated a reference section in Iowa at exposures in a west-facing cutbank of Tom Creek, in the SW-NW-SW section 30, T. 77 N., R. 28 W., Madison County, Iowa.

NELLIE BLY SHALE

(new name in Iowa, Pope, 2009)

Gould (1925), from an unpublished 1914 manuscript by Ohern, applied the term 'Nellie Bly' to shale and sandstone above the Hogshooter (Dennis) Formation and below the Dewey Formation. Oakes (1940) designated the type area for exposures along Nellie Bly Creek in sections 28, 29, 31, 32, T. 24 N., R 13 E., southwest of Ramona, Washington County, Oklahoma. The Nellie Bly Shale overlies the Cherryvale Shale and underlies the Dewey Formation. Where the Pammel Park Limestone Member is absent, the top of the Nellie Bly Shale is at the top of the Harmon Tunnel Coal bed (or its horizon) at the base of the dark shale facies of the Quivira Shale Member of the Dewey Formation.

A reference section in Iowa was designated by Pope (2009) at exposures in a south-facing cutbank of Middle River, 1.1 miles (1.8 km) west of Pammel State Park in the NE-NE-SW section 17, T. 75 N., R. 28 W., Madison County, Iowa.

Harmon Tunnel Coal bed (Pope, 2009)

The Harmon Tunnel Coal bed was named by Pope (2009) for exposures in a south-facing cutbank of Middle River, 1.1 miles (1.8 km) west of Pammel State Park in the NE-NE-SW section 17, T. 75 N., R. 28 W., Madison County, Iowa. It was named from the Harmon Tunnel, the only highway tunnel in the state of Iowa, located in Pammel State Park. The Harmon Tunnel was dug in 1858 by William Harmon to supply water to a sawmill and grist mill. At its type locality, the coal is 2 inches (5 cm) thick and overlies a thick, blocky, light to greenish gray mottled with moderate red mudstone paleosol.

Pope (2009) designated a reference section at exposures in a west-facing cutbank of Tom Creek, in the SW-NW-SW section 30, T. 77 N., R. 28 W., Madison County, Iowa.

CHERRYVALE SHALE

(revised by Pope, 2009)

The Cherryvale Shale was named by Haworth (1898) for exposures in the bluffs around Cherryvale Kansas. Moore (1948, 1949b) defined the subdivisions and refined the usage of the name. Heckel and Watney (2002) located the type section 2 miles (3 km) north of the town of Cherryvale, in the bed of Cherry Creek, just south of the road intersection along the E line of SE-SE-SE section 32, T. 31 S., R. 17 E., Montgomery County, Kansas.

The formation comprises four members in descending order: Westerville Limestone, Wea Shale, Block Limestone, and Fontana Shale (Figure 3). Prior to Watney and others (1989), the Cherryvale also contained the Quivira Shale which was later placed into the overlying Dewey Formation. The Cherryvale Shale overlies the Dennis Formation and underlies the Nellie Bly Shale.

Pope (2009) designated a reference section in Iowa at exposures in a south-facing cutbank of Middle River, 1.1 miles (1.8 km) west of Pammel State Park in the NE-NE-SW section 17, T. 75 N., R. 28 W., Madison County, Iowa.

Westerville Limestone Member

Near DeKalb, Decatur County, Iowa, Bain (1898) used the name DeKalb Limestone to replace the name Fusulina limestone. The Westerville Limestone Member was named by Bain (1898) for exposures on Sand Creek near the town of Westerville [T. 70 N., R. 27 W.], Decatur County, Iowa, and he placed the Westerville 'some little distance above the DeKalb limestone.' Moore and Condra (1932) dropped the name DeKalb in favor of Westerville, and Condra (1933) thought the DeKalb was equivalent to the Winterset Limestone. Moore (1948, 1949b) placed the Westerville within the Cherryvale.

Historically, there has been miscorrelation between the Westerville and the Corbin City and Dewey or Cement City, once members of the Drum Limestone in Kansas. Recently, the Westerville has been correlated to the Drum Limestone of southeast Kansas (Heckel and Watney, 2002), although the Westerville is currently not known in Miami County, Kansas or southward and Drum north of southern Neosho County, Kansas. As a side note, Condra and Upp (1933) traced the so-called Drum Limestone at Kansas City to Winterset, Iowa, where they correlated it with the type Westerville.

The Westerville Limestone Member overlies the Wea Shale Member and underlies the Nellie Bly Shale.

Pope (2009) designated a reference section in Iowa at exposures in a south-facing cutbank of Middle River, 1.1 miles (1.8 km) west of Pammel State Park in the NE-NE-SW section 17, T. 75 N., R. 28 W., Madison County, Iowa.

Wea Shale Member

Named by Moore (1932) and defined by Newell (1935), its type section was located by Moore (1936) near Wea Creek, C east side section 12, T. 18 S., R. 22 E., Miami County, Kansas. Later, Moore (1948, 1949b) applied the name to the shale between the Block and Westerville limestones. The Wea Shale Member overlies the Block Limestone Member and underlies the Westerville Limestone Member. In Madison County, there are several thin argillaceous limestone stringers within the Wea Shale, and we will readily see them at Thayer Quarry.

A reference section in Iowa is designated by Pope (2009) at exposures in a south-facing cutbank of Middle River, 1.1 miles (1.8 km) west of Pammel State Park in the NE-NE-SW section 17, T. 75 N., R. 28 W., Madison County, Iowa.

Block Limestone Member

The Block Limestone Member was named by Moore (1932), and defined by Newell (1935). Moore (1936, 1948) identified roadcuts near the town of Block, Miami County, Kansas as the type section. In Madison County at the Cherryvale Shale reference section, the Block is two layers of lime wackestone, but the upper bed is locally a *Linoproductus* packstone.

At Thayer Quarry, the Block appears as a double limestone in the highwall from a distance, but it is really a series of three limestones (Figure 4). The Block Limestone Member overlies the Fontana Shale Member and underlies the Wea Shale Member. The Block Limestone correlates with the Lower Posideon of Texas.

Pope (2009) designated a reference section in Iowa at exposures in a south-facing cutbank of Middle River, 1.1 miles (1.8 km) west of Pammel State Park in the NE-NE-SW section 17, T. 75 N., R. 28 W., Madison County, Iowa.



Figure 4. Block Limestone (sticking out from cliff face) at Thayer Quarry.

Fontana Shale Member

The Fontana Shale Member was named by Moore (1932) and defined by Newell (1935). Moore (1936) located the type section at exposures near the town of Fontana in the NE corner of section 11, T. 18 S., R. 23 E., and near the middle of west side of NW section 36, T. 18 S., R. 23 E., Miami County, Kansas. A thin coal occurs above a blocky mudstone, near the top of the Fontana Shale around Kansas City (Howe, 1986; Thompson, 1995, 2001; Heckel et al., 2003), but has not been observed in Iowa. The Fontana Shale Member overlies the Winterset Limestone Member of the Dennis Formation and underlies the Block Limestone Member.

In Decatur County the lower part is about 4 ft (1.2 m) of medium-gray blocky mudstone overlain by 7 feet (2.1 m) of light gray shale. A zone of abundant *Derbyia* brachiopods occurs at the base of the shale. In the Thayer Quarry, the Fontana is about 3 to 4 ft (0.9 to 1.2 m) of light to greenish gray mudstone with calcareous nodules in the lower part.

Pope (2009) designated a reference section in Iowa at exposures in a south-facing cutbank of Middle River, 1.1 miles (1.8 km) west of Pammel State Park in the NE-NE-SW section 17, T. 75 N., R. 28 W., Madison County, Iowa.

BRONSON GROUP

Haworth (1895) referred to a 'Triple System' consisting of the Hertha, Bethany, and Winterset Limestones. Adams (1904) named the Bronson and noted that it comprised in ascending order: Hertha Limestone, Galesburg Shale, Dennis Limestone, Cherryvale Shale, and Drum Limestone, equivalent to Haworth's 'Triple System'. Moore (1932) revised the Bronson to include strata from the Critzer Limestone to the Dennis Limestone and further redefined it as comprising the: Hertha Limestone, Ladore (Elm Branch) Shale, Swope Limestone, Galesburg Shale, and Dennis Limestone (Moore, 1948). Heckel and Pope (1992), Heckel and others (1999) and Heckel and Watney (2002) realized the Ladore Shale was miscorrelated and placed it higher in the succession, overlying the Bethany Falls Member of the Swope Formation and underlying the Mound Valley Limestone in southern Kansas. They renamed the shale above the Hertha Formation and below the Swope Formation, the Elm Branch Shale, where the Mound Valley is not present.

Moore (1936) raised the Kansas City to group status, including all strata from the Fontana Shale to Bonner Springs Shale, and later revisions lowered the base of the Kansas City Group to the base of the Hertha Limestone. In Iowa, Ravn and others (1984) used Moore's 1936 definition of the Kansas City Group to raise the Bronson from subgroup to group status (Figure 2). This made the Bronson Group the lowermost major division of the Missourian and reduced the Pleasanton to formational rank within the Bronson. The Bronson Group in Iowa includes in descending order: Dennis, Galesburg, Swope, Elm Branch, Hertha, and Pleasanton. The type locality of the Bronson Group is in the vicinity of Bronson, Bourbon County, Kansas. The Bronson Group is about 100-130 ft (30-40 m) thick in southwest Iowa (Witzke et al., 2003a).

The 984.8-1084.0 foot interval in the GSB SW-4 Riverton core (W-27556) and the 489.6-585.5 foot interval in the Bedford core were designated by Pope (2009) as reference sections in Iowa. The interval from the top of the Winterset Limestone to the top of the Exline Limestone occurs in the Crescent quarry, Pottawattamie County.

DENNIS FORMATION

The Dennis Formation was named by Adams (1903) and defined by Jewett (1932). Moore (1936) described typical exposures near the town of Dennis in the northwest corner of section 14, T. 31 S., R. 18 E., Labette County, Kansas. The formation overlies the Galesburg Shale and underlies the Cherryvale Shale. The formation comprises three members: the Winterset Limestone, Stark Shale, and Canville Limestone, in descending order (Figure 5).

Pope (2009) designated a reference section for Iowa at exposures in a south-facing cutbank of Middle River, 1.1 miles (1.8 km) west of Pammel State Park in the NE-NE-SW section 17, T. 75 N., R. 28 W., Madison County, Iowa.



Figure 5. Profile of Dennis Formation and Cherryvale Shale at Thayer Quarry. Winterset Limestone (light-colored limestone) and Stark Shale members visible, Canville Limestone absent. Note shale parting within Winterset Limestone.

Winterset Limestone Member

The Winterset Limestone Member was named by Tilton and Bain (1897), and Moore (1936) and Baars and Maples (1998) located the type locality of the Winterset in the vicinity of Winterset, Madison County, Iowa, section 22, T. 75 N., R. 28 W. Thompson and others (1956) described and located the Winterset Limestone at its type section. Felton and Heckel (1996) described several cycles of deposition within the Winterset Limestone they termed 'phased regression,' relating them to glacio-eustatic sea level changes.



Figure 6. Exposure of Galesburg Shale to lower Cherryvale Shale at Thayer Quarry. Winterset Limestone (middle of picture) and underlying Stark Shale (lower dark band) can be clearly seen in high wall. The Winterset is one of the major limestones quarried at Thayer. John Pope for scale. Photo by Brian Witzke.

The Winterset Limestone, extensively quarried at the Crescent, Thayer (Figure 6), Osceola, Earlham, Winterset, Decatur County, Jefferson (north of Greenfield) quarries, overlies the Stark Shale Member and underlies the Fontana Shale Member of the Cherryvale Shale. It correlates with the Carthage (Shoal Creek) Limestone of the Illinois Basin, and the upper Brush Creek-Pine Creek limestones of the Appalachian Basin.

Pope (2009) designated a reference section at exposures in a south-facing cutbank of Middle River, 1.1 miles (1.8 km) west of Pammel State Park in the NE-NE-SW section 17, T. 75 N., R. 28 W., Madison County, Iowa.

Stark Shale Member

Hinds and Greene (1915), Moore and Haynes (1917), McCourt (1917), Moore (1920), and Condra (1927) included what is

now the Stark Shale and underlying Canville Limestone as the upper part of the Galesburg Shale Member of the Kansas City Formation. Jewett (1932) named the Stark Shale Member from the town of Stark, Neosho County, Kansas. Moore (1936) described typical exposures near the type area, and Heckel and Watney (2002) designated a principal reference section in a roadcut along the S line SW-SE-SW section 13, T. 27 S., R. 20 E., Neosho County, Kansas. The Stark Shale Member overlies the Canville Limestone Member (or the Galesburg Shale where the Canville is absent) and underlies the Winterset Limestone Member.

Pope (2009) designated a reference section at exposures in a south-facing cutbank of Middle River, 1.1 miles (1.8 km) west of Pammel State Park in the NE-NE-SW section 17, T. 75 N., R. 28 W., Madison County, Iowa.

Canville Limestone Member

The Canville Limestone Member was named by Jewett (1932) for exposures along Canville Creek, and Moore (1936) described exposures in roadcuts about 3 miles (4.8 km) west of Stark, Neosho County, Kansas. Heckel and Watney (2002) located a principal reference section in the S line SW-SE-SW section 13, T. 27 S., R. 20 E. The Canville Limestone Member overlies the Galesburg Shale and underlies the Stark Shale Member. Typically, the Canville consists of less than 1 foot (30 cm) of medium to dark-gray skeletal lime wackestone. In south-central Iowa, it is lenticular and discontinuous with lenses from a few inches (cm), in Madison County, to over 40 ft (64 m) across, in Adair County. It is absent at Thayer Quarry although nearby lenses of limestone may be Canville.

Pope (2009) designated a reference section at exposures in a south-facing cutbank of Middle River, 1.1 miles (1.8 km) west of Pammel State Park in the NE-NE-SW section 17, T. 75 N., R. 28 W., Madison County, Iowa.

GALESBURG SHALE

(new bed recognized by Pope, 2009)

The Galesburg shale was originally named by Adams (1903), and Moore (1936) described a type section north of the town of Galesburg, Neosho County, Kansas. In Iowa, the Galesburg Shale overlies the Swope Formation and underlies the Dennis Formation. In southern Kansas, the Ladore Shale overlies the Swope Formation and underlies the Mound Valley Limestone, which is overlain by Galesburg Shale. Where the Canville Limestone Member of the Dennis is not present, the top of the Galesburg Shale is at the top of the Davis City Coal bed (or its horizon) at the base of the dark fissile shale facies of the Stark Shale Member of the Dennis Formation. Pope (2009) noted in Iowa it contains a single recognized bed, the Davis City Coal, at or near its top.

The Galesburg is usually 6-10 ft (1.8-3 m) of light to greenish gray blocky mudstone with irregularly shaped carbonate concretions in the basal part which may be reworked underlying Bethany Falls Limestone.

A reference section is designated at exposures in a south-facing cutbank of Middle River, 1.1 miles (1.8 km) west of Pammel State Park in the NE-NE-SW section 17, T. 75 N., R. 28 W., Madison County, Iowa.

Davis City Coal bed (new name in Iowa, Pope, 2009)

The Davis City Coal bed was named by Schutter and Heckel (1985) for exposures in a quarry 2 miles (3.2 km) west of Davis City in SE NE section 4, T. 67 N., R. 26 W., Decatur County, Iowa. There is often an ostracodes-rich zone associated with the coal. A few meters downstream from the quarry, glacial striations can be seen on the higher Winterset Limestone.

In Madison and Clarke counties the Davis City Coal varies in thickness from a smut to 1.5 inches (3.81 cm). In the Thayer Quarry, a zone of compressed *Calamites* with spirorbid worm tubes, inarticulate brachiopods, and pecten-like pelecypods, up to 2 ft (60 cm) thick, occurs just above the coal.

Pope (2009) designated a reference at exposures in a south-facing roadcut along County Road P-71 at the south edge of Winterset, in the NW-SW-NW section 6, T. 75 N., R. 27 W., Madison County, Iowa.

SWOPE FORMATION

The name Swope Formation was originally used by Moore (1932) and was defined as it is presently used by Newell (1935) for exposures in Swope Park in Kansas City, Missouri. The Swope Formation overlies the Elm Branch Shale and underlies the Galesburg Shale. In Iowa, the formation comprises three members in descending order: Bethany Falls Limestone, Hushpuckney Shale, and Middle Creek Limestone (Figure 7).

A reference section in Iowa is designated by Pope (2009) at exposures in a south-facing roadcut along County Road P-71 at the south edge of Winterset, in the NW-SW-NW section 6, T. 75 N., R. 27 W., Madison County, Iowa.



Figure 7. Overview of Dennis, Galesburg, and upper Swope formations at Decatur City Quarry. Winterset Member of Dennis is visible as upper tan limestone in high wall and Stark Member as dark band in middle of photo. Galesburg is thick light-colored shale, and Bethany Falls (Swope Formation) is lower limestone bed.

Bethany Falls Limestone Member

Called 'the great limestone at Winterset' by Keyes (1896), Bain (1896) and local quarrymen referred to it as 'Earlham Limestone' for quarry exposures east and southeast of Earlham, Madison County. Bain's (1896) name 'Earlham' was dropped because the name Bethany Falls Limestone (called Bethany Limestone by some early workers) had been first given to that limestone by Broadhead (1862). Originally, the Bethany Falls was defined to include everything from Hertha to Dennis, now the Bronson Subgroup of Kansas and Missouri nomenclature (Keyes, 1896, Bain 1898, and Haworth, 1898). In Iowa, this included the Fragmental, Earlham and Winterset limestones. The Bethany Falls had also been miscorrelated to the lower Hertha Limestone (Bain, 1898, and Tilton and Greene, 1914). Newell (1935)

redefined the Bethany as the upper member of the Swope Formation as it is used today. A type section later described by Moore (1936) was located on the Falls on Big Creek at Bethany, Harrison County, Missouri, SW-SW-NE-SE section 9, T. 63 N., R. 28 W., at the west edge of Bethany (Gentile and Thompson, 2004).

The Bethany Falls Limestone Member overlies the Hushpuckney Shale Member and underlies the Galesburg Shale and is about 22 feet (6.7 m) thick in Madison County. Because of its thickness, it is considered an economic limestone for aggregate material, quarried at Thayer, Logan and Crescent quarries in Pottawattamie County, Jefferson Quarry in Adair County, and Atlantic Quarry in Cass County. Pope (1993, 1994, 1995) traced minor cycles in the Bethany Falls Limestone from Winterset, Iowa to Kansas City, Missouri. Phylloid algae is present in the lower part of the Bethany Falls exposure at Decatur City Quarry which can be readily seen in spoil piles (Figure 8).

The Bethany Falls Limestone correlates with the Macoupin Limestone of Illinois, the Upper Salesville Limestone of Texas, and the lower Brush Creek limestone of the Appalachian Basin.



Figure 8. Close-up of phylloid algae in Bethany Falls Limestone at Decatur City Quarry, quarter for scale. Dark gray chert nodule can be seen in lower right hand corner. Photo by Brian Witzke.

Pope (2009) designated a reference section in Iowa at exposures in a south-facing roadcut along County Road P-71 at the south edge of Winterset, in the NW-SW-NW section 6, T. 75 N., R. 27 W., Madison County, Iowa.

Hushpuckney Shale Member

The name Hushpuckney Shale Member was originally used by Newell, unpublished manuscript, and formally named by Jewett (1932). Newell (1935) defined it and established the type section on Hushpuckney Creek about 2 miles (3.2 km) southwest of Fontana, Miami County, Kansas. Moore (1936) located a type section for exposures on Hushpuckney Creek, and noted it was typically exposed in a railroad cut in the C N line section 22, T. 18 S., R. 24 E., Miami County, Kansas (see Thompson, 2001; Gentile and Thompson, 2004). Baars and Maples (1998) believed it was typically exposed in a railway cut in the C N side section 13, T. 19 S., R 23 E. The latter location is correct. The Hushpuckney Shale Member overlies the Middle Creek Limestone Member and underlies the Bethany Falls Limestone Member. The Hushpuckney normally consists of 3-4 ft (0.9-1.2 m) of dark gray to black fissile shale in its lower part and medium gray shale in its upper part in Madison County.

A reference section in Iowa was designated by Pope (2009) at exposures in a south-facing roadcut along County Road P-71 at the south edge of Winterset, NW-SW-NW section 6, T. 75 N., R. 27 W., Madison County, Iowa.

Middle Creek Limestone Member

The name Middle Creek Limestone was originally used by Newell (in Jewett 1932) and later defined by Newell (1935). Moore (1936) located the type section on Middle Creek at the main highway crossing, 3 miles (4.8 km) east of La Cygne, SW section 22, T. 18 S., R. 24 E (see Baars and Maples, 1998; Thompson, 2001). Heckel and Watney (2002) located the type section east of Middle Creek, west of the SE corner section 36, T 19 S., R 24 E., Linn County, Kansas. The latter location is the same one given by Newell (1935) and correct. The Middle Creek Limestone Member overlies the Elm Branch Shale and underlies the Hushpuckney Shale Member. In Madison County it usually consists of a single bed of lime wackestone 3-6 inches (7.5-15 cm) thick, but may be two limestone beds separated by a thin shale parting.

Pope (2009) designated a reference section in Iowa at exposures in a south-facing roadcut along County Road P-71 at the south edge of Winterset, in the NW-SW-NW section 6, T. 75 N., R. 27 W., Madison County, Iowa.

ELM BRANCH SHALE

(new name in Iowa, Pope, 2009)

The name Elm Branch Shale was originally to be proposed by Newell (in Moore, 1932), but was never formally adopted due to miscorrelation with the Ladore Shale and miscorrelation of overlying Bethany Falls Limestone with Mound Valley Limestone, in Kansas. Since then, the miscorrelations have been corrected, so Heckel (1992), Heckel and Pope (1992), Watney and Heckel (1994) and Heckel and Watney (2002) revived the unused name for the shale between the Swope and Hertha formations. The Elm Branch ranges from 1 ft (30 cm) in the Crescent Quarry (Harrison County) to about 26 ft (8 m) east of Peru (Madison County). The Elm Branch overlies the Hertha Formation and underlies the Swope Formation.

HERTHA FORMATION

The Hertha Formation was derived from the Hertha limestone of Adams (1903). The name was derived from exposures around the former town of Hertha, Neosho County, Kansas. Newell (1935) concluded the limestone there which Adams in 1903 applied the name Hertha is actually the Bethany Falls Limestone of the overlying Swope Formation. The Hertha Formation overlies the Pleasanton Formation and underlies the Elm Branch Shale. In Iowa, the Hertha Formation comprises three members,

in ascending order: East Peru Limestone, Mound City Shale, and Sniabar Limestone. Pope (2009) designated reference sections for the Hertha Formation in Iowa at an outcrop of the Sniabar Limestone with a 'middle shale facies' in a south-facing backslope cutbank on a private road to the waste water treatment plant south of Winterset, SW-NE-SW section 5, T. 75 N., R. 27 W., and without the 'middle shale facies,' in a west-facing cutbank exposures in a tributary to Clanton Creek, NE-SW-NE section 12, T. 74 N., R. 27 W., Madison County, Iowa.

PLEASANTON SHALE

The name Pleasanton was first used by Haworth (1895) for rocks between the upper Pawnee limestone (Coal City) and the base of the overlying Hertha limestone exposed near Pleasanton, Linn County, Kansas. In Kansas, Moore (1932) and in Nebraska, Condra (1935) dropped the name and used the name Bourbon Group. McQueen and Greene (1938) excluded all Desmoinesian strata from the Pleasanton, and Moore (1948) dropped the name Bourbon in favor of Pleasanton. Since there are only three major units and two named coal beds in Iowa, Pope (2009) proposed, as did Ravn and others (1984), that Pleasanton be reduced to formational rank in Iowa becoming the basal part of the Bronson Group and the three major units recognized as members.

The 1063-1084 foot interval in the Riverton core, the 63.0-84.9 foot interval in the Logan core and the 51.4-72.6 foot interval in CP-37 are designated as reference sections in Iowa by Pope (2009). Pope (2009) also designated a reference section in Iowa in a south-facing backslope cutbank on a private road to the waste water treatment plant south of Winterset, SW-NE-SW section 5, T. 75 N., R. 27 W., Madison County.

PLEISTOCENE DENNIS FM. - Winterset Mbr. DENNIS FM. - Stark Sh. GALESBURG SHALE SWOPE FM. Bethany Falls Mbr.

STRATIGRAPHY OF DECATUR CITY QUARRY

Figure 9. Pennsylvanian succession exposed along the south high wall at Decatur City Quarry, Decatur County. The annotated photo above displays the stratigraphy at the quarry, with formation names labeled in uppercase and member names labeled in title case. Photo and annotation by Brian Witzke.

The succession in the Decatur Ouarry ranges from the upper part of the Bethany Falls Member of the Swope Formation to the Winterset Limestone Member of the Dennis Formation of the Bronson Group.

Composite of measured section on eastern and northern highwalls and of core (18-07) drilled at quarry (40.73136°N 93.8725°W, surface elevation 982.14 ft), Decatur County, Iowa Measured with Charles Monson, March 15, 2010, and Jason Vogelgesang, April 1, 2010

PENNSYLVANIAN SUBSYSTEM MISSOURIAN SERIES **BRONSON GROUP**

DENNIS FORMATION

Winterset Limestone Member

20. Limestone, blocky; light gray with orangish-brown rind, fusulinid packstone, very thin shale layer 2 feet above lower contact, silty, reddish tan fusulinids which are concentrated in some areas while sparse in others, productids, small brachiopods, fossil

19. Shale, clayey; orangish-brown, weathered, blocky beds, very fossiliferous, very small crinoid discs and unidentified shell fragments, fossils are concentrated toward top of shale and may be weathering out of overlying limestone.....1.5 ft (0.45 m)

18. Limestone; light gray with orangish-brown rind......0.4 ft (0.12 m)

17. Shale, clayey; orangish-brown, weathered......0.5 ft (0.15 m)

16. Limestone, blocky; light gray with orangish-brown rind, mudstone to wackestone, large productid brachiopods......1.5 ft (0.45 m)

15. Shale, clayey; orangish-brown.....0.1 ft (0.03 m)

14. Limestone, blocky; light gray with orangish-brown rind, mudstone to wackestone, mediumbedded (0.3- to 1.0-foot beds), fractured, medium to dark gray chert nodules,

Stark Shale Member

13. Shale, black, fissile; Grayish black to dark gray, finely micaceous, slightly calcareous, moderately interlaminated with dark gray laminae in upper part, lowermost 2 inches brachiopodrich and calcareous......2.2 ft (0.7 m)

GALESBURG SHALE

12. Shale; Light to medium gray clayey shale interlaminated with light gray silt, wavy laminae, calcareous, 0.5-cm diameter oval nodules, brachiopods,

11. Davis City Coal bed......0.5 in (1.3 cm)

10. Mudstone, paleosol; Greenish-gray to light gray, blocky, slickensided, pyritic, calcareous nodules at base, irregular contact with underlying unit.....7.3 ft (2.2 m)

SWOPE FORMATION

Bethany Falls Limestone Member

9. Limestone, argillaceous lime mudstone; Very light brownish-gray with medium gray mottles, wavy laminations (possibly tidal flat laminations), calcareous concretions, heavily karsted, greenish-gray clay filled tubes (possibly solution-enlarged root molds), slickensided, possibly pedogenized, Pectenoid and myalinid clams, irregular contact with overlying unit......7.2 ft (2.2 m)

7. Shale, clayey, fissile; Greenish-gray, brachiopods and crinoids......0.5 ft (0.15 m)

6. Shale, clayey, fissile; Grayish-black, irregular calcareous lenses and nodules, brachiopods and crinoids.....0.3 ft (0.09 m)

5. Shale, clayey, fissile; Greenish-gray, bryozoa, brachiopods and crinoids......0.1 ft (0.03 m)

4. Limestone; Brownish-gray, wackestone to packstone, wavy-bedded, argillaceous, fossiliferous, phylloid algae from lower contact to 2.0 ft (0.6 m) above lower contact, brachiopods, wavy contact with underlying shale......2.4 ft (0.7 m)

3. Shale, clayey, blocky; Dark greenish-gray to light gray, pyrite, irregular calcareous lenses and nodules, wavy contact with overlying limestone......0.2 ft (0.06 m)

Hushpuckney Shale Member

1. Shale, black, fissile; Grayish black, pyritic with thin laminae and nodules, lower 8 inches carbonaceous, inarticulate brachiopods in upper part.....2.4 ft (0.7 m)






Figure 10. Annotated photo illustrating the Pennsylvanian stratigraphy along the south high wall at Thayer Quarry, Union County. Formation names labeled in uppercase and member names labeled in title case. Prominent units include the Winterset Limestone, Block Limestone, Wea Shale, Westerville Limestone, and Cement City Limestone. The Galesburg Shale, while present, is heavily slumped and mostly covered. The Stark, Fontana, Nellie Bly, and Quivira shales can be seen on highwall but are not prominent. Absent units include Canville and Pammel Park limestones. A more spectacular exposure can be seen on the west high wall. Photo and annotation by Brian Witzke.

The succession in the Thayer Quarry ranges from top of the Bethany Falls Member of the Swope Formation of the Bronson Group to the Cement City Member of the Dewey Formation of the Kansas City Group.

Composite section from descriptions by John Pope in NW-SW-NE Sec. 35, T72N, R28W, and Greg Schildberg in NW-SE Sec 35, T72N, R28W, surface elevation 1034.9 feet, Union County, Iowa

PENNSYLVANIAN SUBSYSTEM MISSOURIAN SERIES KANSAS CITY GROUP

DEWEY FORMATION

Cement City Limestone Member

24. Limestone; Light gray, lower part packstone to grainstone, upper part grainstone, calcite spar						
23. Limestone, argillaceous, nodular2.0 to 3.0 ft (0.6 to 0.9 m)						
22. Limestone; Light gray, wackestone, wavy-bedded4.0 ft (1.2 m)						
21. Limestone, argillaceous, shaly0.8 ft (0.24 m)						
Quivira Shale Member						
20. Shale, calcareous; Greenish-gray, scattered limestone nodules2.7 ft (0.81 m)						
19. Shale, black, fissile						
Pammel Park Limestone equivalent						
18. Shale; Light gray, fossiliferous0.8 ft (0.24 m)						
NELLIE BLY SHALE						
17. Harmon Tunnel Coal bed						

CHERRYVALE SHALE

Westerville Limestone Member

16. Limestone; Greenish-gray, wackestone at base becoming packstone at top, massive, blocky, fine calcite crystals, algal, greenish shale laminations......2.8 ft (0.84 m)

15. Shale, calcareous; Light gray to greenish gray	.0.5 ft (0.15 m)
--	------------------

14. Limestone; Tan, wackestone, massive.....1.3 ft (0.4 m)

Wea Shale Member

13. Shale; Medium to dark gray, fossiliferous......4.0 ft (1.2 m)

12. Shale; Dark gray, four to five bluish gray carbonate stringers; fossiliferous: brachiopods, fenestrate bryozoans, crinoids, gastropods, pelecypods, filled burrows......9.0 ft (2.7 m)

Block Limestone Member

11. Limestone; Blue-gray, series of three limestones separated by shales, lower two limestones packstones, upper limestone wackestone......2.0 ft (0.6 m)

Fontana Shale Member

BRONSON GROUP

DENNIS FORMATION

Winterset Limestone Member

9. Limestone, argillaceous; Light gray, fine-grained, greenish shale stringers, fusulinids, crinoids, brachiopods......2.4 ft (0.72 m)

7. Shale, calcareous; Greenish-gray, fusulinids.....0.6 ft (0.18 m)

6. Limestone, argillaceous; Light gray to brownish gray, wackestone to packstone, fusulinids, crinoids, brachiopods......1.6 ft (0.48 m)

5. Shale, gray.....1.5 ft (0.45 m)

Stark Shale Member

3. Shale, clayey; Greenish-gray	2.0 ft (0.6 m)
2. Shale, black, fissile	1.6 ft (0.48 m)
GALESBURG SHALE	

1. Shales and mudstones.....7.0 ft (2.1 m)

REFERENCES

- Adams, G.I., 1903, Stratigraphy of the region: *in* Adams, G.I., Girty, G.H., and White, D., Stratigraphy and paleontology of the Upper Carboniferous rocks of the Kansas section: U.S. Geological Survey Bulletin 211, p. 17-52.
- Adams, G.I., 1904, Geology of the Iola quadrangle, *in* Adams, G.I., Haworth, E., and Crane, W.R., Economic geology of the Iola quadrangle, Kansas: U.S. Geological Survey Bulletin 238, 83 p.
- Baars, D.L., and Maples, G.G., 1998, Lexicon of geologic names of Kansas (through 1995): Kansas Geological Survey Bulletin 231, 271 p.
- Bain, H.F., 1896, Geology of Appanoose County, *in* Calvin, S.M., and Bain, H.F., Annual Report, 1895, Iowa Geological Survey, v. 5, p. 361-438.
- Bain, H.F., 1898, Geology of Decatur County, Iowa: Iowa Geological Survey, Vol. 8, p. 255-309.
- Broadhead, G.C., 1862, Transactions of the St. Louis Academy of Science, v. 2, p. 311.
- Broadhead, G.C., 1868, Coal measures in Missouri: Academy of Science of St. Louis Transactions, v. 2, p. 311-333.
- Broadhead, G.C., 1873, Geology of northwestern Missouri, *in* Part II of Preliminary report on the iron ores and coal fields, from field work of 1872: Missouri Geological Survey, 433 p.
- Cline, L.M., 1941, Traverse of upper Des Moines and lower Missouri series from Jackson County, Missouri,to Appanoose County, Iowa: American Association of Petroleum Geologists Bulletin, v. 25, p. 23-72.
- Condra, G.E., 1927, The stratigraphy of the Pennsylvanian System in Nebraska: Nebraska Geological Survey Bulletin 1, 291 p.
- Condra, G.E., 1930, Correlation of the Pennsylvanian beds in the Platte and Jones Point sections of Nebraska: Nebraska Geological Survey Bulletin 3, 57 p.
- Condra, G.E., 1933, The Missouri Valley traverse in Iowa, north of the Jones Point deformation: Nebraska Geological Survey Paper 2, 24 p.
- Condra, G.E., 1935, Geologic cross-section, Forest City, Missouri, to Du Bois, Nebraska: Nebraska Geological Survey Paper 8, 23 p.
- Condra, G.E., 1949, The nomenclature, type localities and correlation of the Pennsylvanian subdivisions in eastern Nebraska and adjacent states: Nebraska Geological Survey Bulletin 16, 67 p.
- Condra, G.E., and Upp, J.E., 1933a, The Red Oak-Stennett-Lewis Traverse of Iowa: Nebraska Geological Survey Paper 3, 23 p.
- Condra, G.E., and Upp, J.E., 1933b, The Middle River traverse of Iowa: Nebraska Geological Survey Paper 4, 31 p.
- Felton, R.M., and Heckel, P.H., 1996, Small-scale cycles in Winterset Limestone Member (Dennis Formation, Pennsylvanian of northern Midcontinent) represent 'phased regression': Geological Society of America Special Paper 306, p. 389-397.
- Gentile, R.J., and Thompson, T.L., 2004, Paleozoic succession in Missouri, Part 5, Pennsylvanian Subsystem: Missouri Geological Survey, Report of Investigations 70, 1225 p.
- Gould, C.N., 1925, Index to the stratigraphy of Oklahoma: Oklahoma Geological Survey, v. 35, 115 p.
- Haworth, E., 1895a, The stratigraphy of the Kansas Coal Measures: American Journal of Science, no. 3, v 50, p. 452-466.

- Haworth, E., 1898, Special report on coal of the University Geological Survey of Kansas: Kansas Geological Survey, v. 3, 347 p. (includes Haworth and Crane, 1898).
- Heckel, P.H., 1992, Revision of Missourian (lower Upper Pennsylvanian) stratigraphy in Kansas and adjacent states: Kansas Geological Survey Open-File Report 92-60. 182 p.
- Heckel, P.H., 1994, Evaluation of evidence for glacial-eustatic control over marine Pennsylvanian cyclothems in North America and consideration of possible tectonic effects: *in* Dennison, J.M., and Ettensohn, F.R., eds., Tectonic and Eustatic Controls on Sedimentary Cycles: SEPM Concepts in Sedimentology and Paleontology, no. 4, p. 65-87.
- Heckel, P.H., 1999, Overview of Pennsylvanian (Upper Carboniferous) stratigraphy in Midcontinent region of North America; *in* Guidebook for XIV-ICCP Field Trip #8: Middle and Upper Pennsylvanian (Upper Carboniferous) cyclothem succession in Midcontinent Basin, U.S.A., Heckel, P.H., editor: Kansas Geological Survey Open-file Report 99-27, p. 68-102.
- Heckel, P.H., Boardman, D.R., Watney, W.L., Barrick, J.E., and Pope, J.P., 1999, Description of field trip stops; *in* Guidebook for XIV-ICCP Field Trip #8: Middle and Upper Pennsylvanian (Upper Carboniferous) cyclothem succession in Midcontinent Basin, U.S.A., Heckel, P.H., ed., Kansas Geological Survey Open-file Report 99-27, p. 13-67.
- Heckel, P.H., and Pope, J.P., 1992, Stratigraphy and cyclic sedimentation of Middle and Upper Pennsylvanian strata around Winterset, Iowa, North-central Iowa; *in* North-Central Section Geological Society of America 26th Annual Meeting, Field Trip #5: Iowa Geological Survey Guidebook Series #14.
- Heckel, P.H., and Watney, W.L., 2002, Revision of stratigraphic nomenclature and classification of the Pleasanton, Kansas City, Lansing, and lower part of the Douglas groups (lower Upper Pennsylvanian, Missourian) in Kansas: Kansas Geological Survey Bulletin 246, 69 p.
- Hinds, H., 1912, The coal deposits of Missouri: Missouri Bureau of Geology and Mines, v. 11, 2nd series, 503 p.
- Hinds, H., and Greene, F.C., 1915, The stratigraphy of the Pennsylvanian series in Missouri: Missouri Bureau of Geology and Mines, v. 13, 2nd series, 407 p., 32 pls.
- Keyes, C.R., 1893, Geological formations of Iowa: Iowa Geological Survey, v. 1, 144 p.
- Keyes, C.R., 1894, Coal deposits of Iowa: Iowa Geological Survey, v. 2, 536 p.,
- Keyes, C.R., 1896, Serial nomenclature of the Carboniferous: American Geologist, v. 18, p. 22-28.
- Jewett, J.M., 1932, Brief discussion of the Bronson group in Kansas, *in* Guidebook, 6th Regional Field Conference, Kansas Geological Society, Pennsylvanian system of Kansas: Kansas Geological Survey, p. 99-103.
- Jewett, J.M., O'Conner, H.C., and Zeller, D.E., 1968, Pennsylvanian System, *in* Zeller, D.E., ed., The stratigraphic succession in Kansas: Kansas Geological Survey Bulletin 189, p. 21-43.
- Landis, E.R., and Van Eck, O.J. 1965, Coal resources of Iowa: Iowa Geological Survey Technical Paper 4, 141 p.
- McCourt, W.E., 1917, The geology of Jackson County: Missouri Bureau of Geology and Mines, v. 14, 2nd series, 157 p.
- McQueen, H.S., and Greene, F.C., 1938, The geology of northwestern Missouri: Missouri Geological Survey and Water Resources, v. 25, 2nd series, 217 p.
- Moore, R.C., 1920, Oil and gas resources of Kansas; Part 2, Geology of Kansas: Kansas Geological Survey Bulletin 6, pt. 2, 98 p.

- Moore, R.C., 1931, Correlation chart; in Guidebook, 5th Annual field Conference; Kansas Geological Society.
- Moore, R.C., 1932, A reclassification of the Pennsylvanian system in the northern mid-continent region: *in* Guidebook, 6th Regional Field Conference, Kansas Geological Society: Kansas Geological Survey, p. 80-97.
- Moore, R.C.,1936, Stratigraphic classification of the Pennsylvanian rocks of Kansas: Kansas Geological Survey Bulletin 22, 256 p.
- Moore, R.C., 1948, Classification of Pennsylvanian rocks in Iowa, Kansas, Missouri, Nebraska, and northern Oklahoma: American Association of Petroleum Geologists Bulletin, v. 32, no. 11, p. 2011-2040.
- Moore, R.C., 1949b, Divisions of the Pennsylvanian system in Kansas: Kansas Geological Survey Bulletin 83, 203 p.
- Moore, R.C., and Condra, G.E., 1932, Geologic map of parts of Kansas and Nebraska, 9loose sheet), *in* Guidebook, 6th Annual Field Conference, Kansas Geological Society, Carboniferous rocks of eastern Kansas, eastern Nebraska, and western Missouri: Kansas Geological Survey, 125 p., scale 1:360,000.
- Moore, R.C., Frye, J.C., and Jewett, J.M., 1944, Tabular descriptions of outcropping rocks in Kansas: Kansas Geological Survey Bulletin 52, pt. 4, No. 52-4, p. 127-212
- Moore, R.C., Frye, J.C., Jewett, J.M., Lee, W., and O'Conner, H.G., 1951, The Kansas rock column: Kansas Geological Survey Bulletin 89, 132 p.
- Moore, R.C., and Haynes, W.P., 1917, Oil and gas resources of Kansas: Kansas Geological Survey Bulletin 3, 391 p.
- Newell, N.D., 1935 (1936), The geology of Johnson and Miami counties, Kansas: Kansas Geological Survey Bulletin 21, pt. 1, p. 1-150.
- Oakes, M.C., 1940, Geology and mineral resources of Washington County, Oklahoma: Oklahoma Geological Survey Bulletin 62, 208 p.
- Ohern, D.W., 1910, The stratigraphy of the older Pennsylvanian rocks of Oklahoma: Oklahoma State University Research Bulletin, v 4, 40 p.
- Pope, J.P., 2009, Description of units, revision of stratigraphic nomenclature, and reclassification of the Morrowan, Atokan, Desmoinesian, Missourian, and Virgilian stages (Cherokee, Marmaton, Bronson, Kansas City, Lansing, Douglas, Shawnee, and Wabaunsee groups) in Iowa: Iowa Geological Survey, unpublished manuscript, 130 p.
- Pope, J.P., Witzke, B.J., Anderson, R.R., Bunker, B.J., Ludvigson, G.A., and Greeney, S., 2002, Bedrock geology of south-central Iowa, Digital geologic map of Iowa, Phase 4: South-Central Iowa: Iowa Geological Survey, OFM-02-1.
- Ravn, R.L., Swade, J.W., Howes, M.R., Gregory, J.L., Anderson, R.R., and Van Dorpe, P.E., 1984, Stratigraphy of the Cherokee Group and revision of Pennsylvanian stratigraphic nomenclature in Iowa: Iowa Geological Survey Technical Information Series No. 12, 75 p.
- Schutter, S.R., and Heckel, P.H., 1985, Missourian (early Late Pennsylvanian) climate in midcontinent North America. International Journal of Coal Geology, v. 5, p. 111-140.
- Thompson, T.L., 2001, Lexicon of stratigraphic nomenclature in Missouri: Missouri Department of Natural Resources, Division of Geology and Land Survey Report of Investigations 73, 367 p.
- Thompson, M.L., Verville, G.J., and Lokke, D.H., 1956, Fusulinids of the Desmoinesian Missourian contact: Journal of Paleontology, v. 30, p. 793-810, Pls. 89-93.

- Tilton, J.L., 1914, The proper use of the geological name, 'Bethany': Proceedings of the Iowa Academy of Science, v. 2, p. 207-211
- Tilton, J.L., 1921, The Missouri Series of the Pennsylvanian *in* southwestern Iowa: Iowa Geological Survey Annual Report, Excerpt 29, 1919 and 1920, p. 223-313.
- Tilton, J.L., and Bain, H.F., 1897, Geology of Madison County, *in* Calvin, S.M., and Loenard, A.G., Annual report of 1896, Iowa Geological Survey, v. 7, p. 489-539.
- Watney, W.L., French, John, and Franseen, E.K., 1989, Sequence stratigraphic interpretations and modeling of cyclothems in the Upper Pennsylvanian (Missourian) Lansing and Kansas City groups in eastern Kansas: Kansas Geological Society 41st Annual Field Trip, 211 p.
- Winslow, A., 1892, The Missouri Coal Measures and the conditions of their deposition: Geological Society of America Bulletin, v. 3, p. 109-121.
- Witzke, B.J., 2003a, Virgilian stratigraphy of southwest Iowa: unpublished cross-sections, Iowa Geological Survey.

PALEONTOLOGY AND PALEOECOLOGY OF THE PENNSYLVANIAN IN SOUTH-CENTRAL IOWA

Charles C. Monson Iowa Geological & Water Survey Iowa Dept. Natural Resources Iowa City, IA 52242-1319 <u>charles.monson@dnr.iowa.gov</u>

INTRODUCTION

The Pennsylvanian is known for its coal deposits. In Iowa, these deposits are remnants of peat deposited in coastal and deltaic wetlands (Anderson, 1998). However, much of the Pennsylvanian rock record reflects not the coal swamps themselves, but the dynamic processes of sea level rise and fall which helped make the preservation of coal swamp sediments possible. Transgressions inundated coastal environments, beginning the coal formation process by burying peat deposits. Continued deepening led to the deposition of shallow-water units such as limestones, typically followed by highstand shales. Subsequent sea-level drop permitted the reestablishment of coal swamps in the next cycle. At Thayer and Decatur quarries, these cycles are reflected in an abundance of macroscopic shallow marine taxa—bryozoans, brachiopods, algae, and foraminifera, among others—as well as some plants and marine microfossils.

COAL SWAMPS

Broadly speaking, Iowa was a low-lying tropical area in the Upper Pennsylvanian. Due to the relatively flat topography, even a minor change in sea level could shift the shoreline considerably and change the depositional environment over large swathes of the state (Anderson, 1998).

Coal swamps of the Iowa Pennsylvanian sprang up in coastal areas, much like modern mangrove swamps and wetlands such as the Everglades. The large extent of some Pennsylvanian coal deposits indicates that these swamps must have contained enormous amounts of biomass. These swamps were dominated by spore-bearing plants which probably enjoyed year-round warm weather (Anderson, 1998). Coal swamp flora in various parts of the world included gigantic seed ferns and lycopods (also known as 'clubmosses'), some of which may have exceeded 40 m in height (Thomas and Cleal, 1993).

Coal deposits, such as the Davis City Coal of the Galesburg Shale, often occur just above sequence boundaries in the cyclothemic succession. The Galesburg was described by Schutter and Heckel (1985) as a paleosol deposited at lowstand. Schutter (pers. comm. with Witzke, 2010) further specified that the Galesburg was probably "a coastal marsh paleosol, developed during the last subaerial phase of submergence" (based on coloration and presence of coal and pyrite) but subjected to "weathering in a better-drained environment...[at] the acme of the regression" (based on clay mineralogy).

Above the coal bed is a zone of fossiliferous shale, including remains of *Calamites*, horsetail plants which towered 20 meters or more above the floor of the swamp (Thomas and Cleal, 1993). Horsetails are still extant, but the modern version, *Equisetum*, is typically much smaller than its Pennsylvanian counterpart.

Fissile, reflective black shales from this unit can be split to reveal fine striations on the rock; these are the *Calamites* fossils. The *Calamites* layer at Thayer is lenticular, an indication of variable current energy in the depositional environment. Shallow and restricted marine fauna—spirorbid (polychaete) worm tubes, inarticulate brachiopods, and pelecypods—are also present in the zone, providing evidence that these strata represent the beginning of transgression (Heckel and Pope, 1992).

The transition from the Desmoinesian Stage to the Missourian Stage saw a drop in coal bed abundance in the Midcontinent. Schutter and Heckel (1985) attribute this to climate changes bringing drier conditions that discouraged coal forest formation. This was the start of a general shift towards drier conditions in the Permian.

SHALLOW MARINE DEPOSITS: ALGAE AND FORAMINIFERA

Above the Galesburg Shale is a relatively thin bed of phosphatic shales belonging to the Stark Member. Phosphatic shales may be indicative of sediment starvation. They often exhibit a high spike on gamma ray subsurface logs, since the mud that was deposited at highstand (or maximum marine water depth) accumulated uranium and other radioactive isotopes over time (Thomas Marshall, pers. comm.). The Stark contains orbiculid inarticulate brachiopods, which occur in a variety of depositional settings but can be indicative of dysoxic conditions (Hiatt and Budd, 2003). All these lines of evidence fit the interpretation of these strata as condensed-interval highstand deposits.

The Stark is succeeded by thick deposits of the Winterset Limestone, one of the primary economic limestone deposits mined at these quarries. These beds reflect shallower, warmer marine depositional conditions during the regressive phase of the cyclothem. The Winterset contains a shallowing-upward sequence (Heckel and Pope, 1992). The lowermost beds of the Winterset at Thayer Quarry are limestone with interspersed shale laminations, probably deposited below wave base; fossils such as brachiopods and crinoids are present, but the rock is matrix-supported. Upper beds were deposited above wave base; they contain a wider range of fossils, including some bryozoan pieces. At the Grand River Quarry (not visited on this trip), I observed a burrow filled with fossil hash in the upper Winterset.

The Winterset is notable for its distinctive fusulinid packstone beds. Fusulinids are benthic foraminiferans which are easily recognizable thanks to their distinctive shape, which is suggestive of a flattened football. The Winterset marker bed fusulinids, *Triticites* (probably *T. ohioensis*), are roughly the size and shape of a grain of rice. They are densely packed in some parts of the upper Winterset, although there is significant lateral variation and some parts of the beds have only sparse fusulinids. Lower in the column, in the Bethany Falls, the dominant fusulinid is *Eowaeringella ultima*; this difference in fusulinid faunas aids in distinguishing the two units from one another and in correlating them with units in other parts of North America.

Thompson et al. (1956) commented on the "very prolific fauna of *Triticites*" in the Winterset, based on collections from the Winterset's type locality near Winterset in Madison County. *T. ohioensis* dominates the assemblage, but Thompson et al. also reported "an abnormally large fusulinid near the middle part of the Winterset" at the Winterset quarry; they named this new species *T. winterensis*. *T. ohioensis* is described as "large and highly elongate fusiform in shape with a spirotheca that has a typical and well-developed keriothecal structure (Figure 1). *T. winterensis* (Figure 2) is larger and "has many features which indicate advancement," as Thompson et al. put it. Thompson (1957), as part of a



Figure 1. *Triticites ohioensis*, SUI 72456, axial section, from the Winterset Limestone. Rephotographed by Charles Monson.

comprehensive review of Midcontinent Missourian fusulinids, recognized that *winterensis* differed substantially from the type species of *Triticites* and referred it to the genus *Kansanella*, subgenus *Iowanella*.




Figure 2. *Kansanella* (*Iowanella*) *winterensis*, SUI 72260, axial section, from the Winterset Limestone. Rephotographed by Charles Monson.

Ross (1969) discussed the paleoecology of *Triticites* in the Upper Pennsylvanian of Texas. These organisms lived at the sediment-water interface on shallow carbonate shelves. Ross attempted to relate morphology to environment, suggesting, for example, that thick-shelled species associated with calcarenites (deposited above wave base) were adapted to withstand relatively high wave energy, while thin-walled species might inhabit lagoons and mud flats.

In the uppermost beds of the Winterset, as in many other upper cyclothem limestones in the Midcontinent, we find *Osagia*, a colonial form which consists of algae-foraminiferan intergrowths (Moore, 1964). The intergrowths accrete around a nucleus—typically a shell fragment or rock grain—creating laminated, subspherical to subelliptical pellets. Toomey et al. (1989) argued that such structures

should be called "osagid grains," since the generic term *Osagia* falsely implies a distinct taxon rather than a morphological state that may involve a variety of algae or foram taxa. Nevertheless, the term *Osagia* is still used informally by some workers.

Osagia colonies apparently included photosynthetic algae and thus are indicative of photic zone conditions. The grains are coated on all sides, an indication that they were deposited above wave base and were regularly moved by wave action. Upper cyclothem occurrences of *Osagia* may have been deposited in hypersaline waters in lagoons and along shelf margins during regression (Moore, 1964).

The Bethany Falls Limestone also contains photic-zone algal growth—in this case, large plates of phylloid algae (Figure



Figure 3. Phylloid algae in Bethany Falls Limestone, Decatur City Quarry, Decatur County, quarter for scale.

3). The term "phylloid" is derived from the Greek term for leaf and refers to the shape of the algal blades. The "leaves" are quite thin but may be up to several centimeters in length. Phylloid algae probably resembled short erect plants with simple cup shapes or with broad "leaves" that dropped off upon death (Baars and Torres, 1991; Scholle and Ulmer-Scholle, 2003). They most likely grew rapidly (Fraser, 1991) and may have been a source of much of the carbonate sediment in some of these limestones (Ball et al., 1977).

Phylloid algae are found in reservoir rocks in some Late Paleozoic deposits. As such, they have been of considerable interest to petroleum geologists. These algae are often described as being analogous to modern seagrass, forming thickets and 'meadows' on the seafloor and possibly encouraging mound growth by baffling sediment. There has been some debate over the extent to which these algae actually influenced seafloor topography (see, for instance, Heckel and Cocke, 1969, and Ball et al., 1977), but it is undeniable that they form a significant component of large-scale features such as mound complexes in Kansas, New Mexico, and Texas (Heckel and Cocke, 1969) and banks in the Illinois Basin (Fraser, 1991). They did not form large-scale ocean floor relief features in the Pennsylvanian of Iowa, however.

Phylloid algae "leaves" in cross-sectional view could be mistaken for shell fragments at first glance. Rocks containing abundant phylloid algae are informally called "potato chip rocks" by some Pennsylvanian workers. Baars and Torres (1991) liken the "leaves" to corn flakes ("Broken calcified remains were often piled up like corn flakes to form prolific reservoir rocks in the Paradox basin...in Kansas, and elsewhere worldwide"). Due to safety considerations, it may not be possible to examine these algae in the quarry wall, but they should be readily visible in large pieces of float at Decatur Quarry.

WEA SHALE

Thayer Quarry presently features an extensive spoil pile of the Wea Shale which visitors can traverse on foot. This unit has a nodular limestone component, but it is dominated by black highstand shales. The Wea is one of the most fossiliferous deposits in the Pennsylvanian of Iowa (John P. Pope, pers. comm.). As the shale weathers and crumbles, large numbers of marine fossils are freed from the rock. Fossils of the Wea at this location have undergone at least partial silicification, allowing otherwise fragile fossils (such as fenestrate bryozoans) to survive the weathering away of the host rock and allowing

morphological features of the fossils to be preserved in great detail.

Wea fossils include a wide range of fauna, including abundant marine brachiopods (such as Derbyia, Juresania, and *Composita*), pelecypods, ramose bryozoans, and crinoids. Even seemingly nondescript sheets of black shale can vield fossils. Small shell impressions are visible as ribbed, reflective surfaces on bedding planes, and casts of conodont elements are also present on close inspection with a hand lens. Large U-shaped burrows (Figure 4) and slabs representing burrows filled with crinoid hash and Neochonetes sp. are present (Figure 5). Field trip participants will be given the opportunity to collect fossils from the Wea spoil pile.



Figure 4. U-shaped filled burrow found on spoil pile of Wea Shale at Thayer Quarry, rock hammer for scale.



Figure 5. Brachiopods (*Neochonetes* sp.) and crinoid fossil hash in Wea Shale Member of Cherryvale Shale. *Neochonetes* can be identified by half-moon wing-shaped shells. Crinoids are circular disks in the photo. Since these brachiopods and crinoids are marine creatures, geologists infer that the sediment that ultimately turned into the shale was deposited in a marine environment.

REFERENCES

- Anderson, W.I., 1998. Iowa's geological past: three billion years of change. University of Iowa Press, Iowa City, 424 p.
- Baars, D.L., and Torres, A.M., 1991, Late Paleozoic phylloid algae—a pragmatic review: Palaios, v. 6, p. 513–515.
- Ball, S.M., Pollard, W.D., and J.W. Roberts, 1977, Importance of phylloid algae in development of depositional topography—reality or myth?, in Frost, S.H., Weiss, M.P., and Saunders, J.B., eds., Reefs and related carbonates—ecology and sedimentology: AAPG Studies in Geology, 4, p. 239–259.
- Fraser, G.S., 1991, Upper Pennsylvanian algal bank limestones on the northern margin of the Illinois Basin, Livingston County, Illinois: Illinois State Geological Survey Circular, 548.

- Heckel, P.H., and Cocke, J.M., 1969, Phylloid algal-mound complexes in outcropping Upper Pennsylvanian rocks of mid-continent: American Association of Petroleum Geologists Bulletin, vol. 53, no. 5, p. 1058–1074.
- Heckel, P.H., and Pope, J.P., 1992, Stratigraphy and cyclic sedimentation of Middle and Upper Pennsylvanian strata around Winterset, Iowa: Iowa Geological Survey Bureau Guidebook Series, no. 14, 53 p.
- Hiatt, E.H., and Budd, D.A, 2003, Extreme paleoceanographic conditions in a Paleozoic oceanic upwelling system: Organic productivity and widespread phosphogenesis in the Permian Phosphoria Sea: Geological Society of America Special Papers, vol. 370, p. 245–264.
- Moore, R.C, 1964, Paleoecological aspects of Kansas Pennsylvanian and Permian cyclothems, in Merriam, D.F., ed. Symposium on cyclic sedimentation: Kansas Geological Survey, Bulletin, 169:287–380.
- Ross, C.A., 1969, Paleoecology of Triticites and Dunbarinella in Upper Pennsylvanian strata of Texas: Journal of Paleontology, vol. 43, no. 2, p. 298–311.
- Scholle, P.A., and Ulmer-Scholle, D.S., 2003, A color guide to the petrography of carbonate rocks: grains, textures, porosity, diagenesis: AAPG Memoir, 77, 474 p.
- Schutter, S.R., and Heckel, P.H., 1985, Missourian (early Late Pennsylvanian) climate in Midcontinent North America, in Phillips, T.L., and Cecil, C.B., eds., Paleoclimatic controls on coal resources of the Pennsylvanian System of North America: International Journal of Coal Geology, vol. 5, p. 111–140.
- Thomas, B.A. and Cleal, C.J., 1993, The coal measures forests: National Museum of Wales, 32 p.
- Thompson, M.L., 1957, Northern Midcontinent Missourian fusulinids: Journal of Paleontology, vol. 31, no. 2, p. 259–328.
- Thompson, M.L., Verville, G.J., and Lokke, D.H., 1956, Fusulinids of the Desmoinesian—Missourian contact: Journal of Paleontology, vol. 30, no. 4, p. 793-810.
- Toomey, D.F., Lowenstein, T.K. and Mitchell, R.W., 1989, Re-examination of laminated osagid grains from a Lower Permian Midcontinent limestone: Palaios, vol. 4, no. 1, p. 51–62.
- Wahlman, G.P., 2007, Fusulinid biostratigraphy of Middle Pennsylvanian–Lower Permian cyclothemic sequences in Midcontinent North America: South-Central Geological Society of America Abstracts with Programs, vol. 39, no. 3, p. 20.

STOP 2: WEA SHALE MEMBER of CHERRYVALE FORMATION (lower part)

The following faunal list was provided by John Pope of Northwest Missouri State University. The list was compiled for a 1992 GSI fieldtrip to the Winterset area but is also applicable to the Wea exposure at Thayer Quarry.

Brachiopods

Neospirifer triplicatus Neospirifer triplicatus alatus *Neospirifer latus Composita trilobata* Composita ovata Composita subtilita Neochonetes sp. *Chonetinella flemingi* Punctospirifer kentuckyensis Meekella striatocostata Cleiothyridina orbicularis Leptalosia ovalis Derbyia crassa Derbyia bennetti *Derbyia* sp. Linoproductus prattenianus Linoproductus missouriensis? Linoproductus platyumbonus Linoproductus sp. Dielasma bovidens Orbiculoidea capuliformis Orbiculoidea missouriensis Lingula carbonaria Juresania nebrascensis Pulchratia symmetrica Antiquatonia portlockianus Phricodothyris perplexa Crurithyris planoconvexa *Echinaria semipunctatus*

Trilobite

Ameura sangamonensis

Bryozoans

Megacanthopora sp. Rhabdomeson sp. Rhombopora lepidodendroides Cyclotrypa nebrascensis Fenestrellina? sp. *Fenestella*? sp. *Polypora* sp. *Septapora* sp. *Tabulipora* sp.

Crinoids

Delocrinus sp. Aesiocrinus sp. Ethelocrinus sp. Vertigocrinus sp. Apographiocrinus sp. Erisocrinus sp. Stellarocrinus sp. Plaxocrinus sp. Many Pirasocrinidae, Cymbiocrinidae, and Ampelocrinidae, plates, stems, and partial

cups.

Worms

Spirorbis sp. *Serpulopsis* sp.

Forams

Triticites sp.

Ostracodes

Several genera

Fish teeth

Cladodont type Agassizodus? sp. Caseodus? sp. Petalodus allegheniensis

Corals

Stereostylus sp. *Kionophyllum*? sp.

Snails

Straparollus (Straparollus) sp. Straparollus (Amphiscapha) sp. Bellerophon (Bellerophon) sp. Bellerophon (Pharkidonotus) sp. Platyceras sp. Naticopsis (Naticopsis) sp. Naticopsis (Jedra) sp. Baylea? sp. Goniasma? sp. Donaldina? sp. Trepospira sp. Many other genera

Clams

Myalina (Orthomyalina) sp. *Myalina (Myalinella)* sp. Wilkingia terminale *Septamyalina* sp. Acanthopecten sp. Aviculopecten sp. Parallelodon sp. *Monopteria* sp. *Streblopteria* sp. *Clavicosta* sp. *Clinopistha* sp. Nuculopsis sp. Permophorus sp. *Edmondia* sp. Paleyoldia sp. *Phestia* sp. *Solemya* sp. *Volsellina* sp. *Streblochondria* sp. Pinna sp. Promytilus sp.

Guidebook 86

PLEISTOCENE GEOLOGY IN DECATUR AND UNION COUNTIES, SOUTH-CENTRAL IOWA

Brian J. Witzke

Iowa Geological & Water Survey Iowa Dept. Natural Resources Iowa City, IA 52242-1319 <u>brian.witzke@dnr.iowa.gov</u>

The field trip area traverses the landform region known as the Southern Iowa Drift Plain (Figure 1). This region is characterized by a succession of pre-Illinoian glacial tills, paleosols, and various inter- and intra-till clays, sands, and gravels capped by a blanket of younger Peoria Loess. This area includes the historic reference sections for the so-called "Nebraskan" and "Kansan" glacial stages as well as the inferred "Aftonian" interglacial stage. Oddly enough, the type section for the "Kansan" glacial stage lies in Union County, Iowa (between Thayer and Afton).

The "Kansan" and "Nebraskan" glacial stages, once considered to be the two oldest glaciations of the Pleistocene, are now known to be an inadequate representation of the complex and numerous Early Pleistocene glaciations that characterized Midwestern United States. This became apparent when the glacial successions of Iowa and Nebraska were re-examined by workers in the 1970s and 1980s (see especially Boellstorff, 1978). Boellstorff found additional sediments below the classic "Kansan-

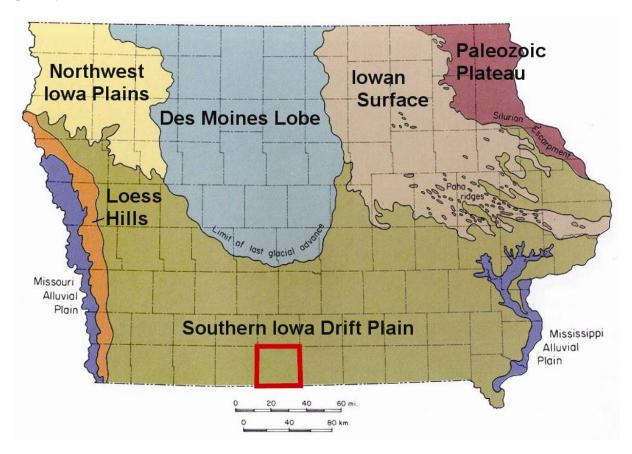


Figure 1. Landform regions of Iowa. Red box marks borders of Decatur County, in the Southern Iowa Drift Plain.

Guidebook 86

Aftonian-Nebraskan" succession in Union County that included a clay-silt unit (with paleosol) and an additional basal glacial till. The clay-silt unit includes a volcanic ash that was dates at 2.2 million years old. It was now clear that the Pleistocene succession of south-central Iowa includes at least three till units (and probably more), each separated by paleosol horizons and interglacial deposits. The pre-Illinoian glacial deposits were given informal names by Boellstorff (A, B, and C tills), but much work remains to be done to formally define the full Pleistocene lithostratigraphy of Iowa. In fact, the Pleistocene remains the most poorly defined portion of the entire Phanerozoic stratigraphic succession in Iowa. Continuing investigations are vitally needed to fully document the Pleistocene succession in Iowa, the best preserved record of Pleistocene continental glaciations in all of North America (if not the world).

Glacial till directly overlies the Pennsylvanian bedrock over much of the field trip area. A very nice clay-rich glacial till east of Lamoni (about 15 feet thick) was visited in preparation for this field trip (GPS location 40.63208, -93.85275). The till at this locality directly overlies Pennsylvanian limestone strata with well-preserved glacial striations on the limestone surface at the contact (Figure 2). The compass-measured orientation of these striations was N5°W with a magnetic declination of N5°E. Therefore, the striations are oriented due north-south at this locality. The clay-rich till contains clasts of igneous, metamorphic, and sedimentary rocks, notably red Sioux Quartzite clasts derived from southern Minnesota. An interesting soft white band (superficially resembling volcanic ash) associated with calcareous concretions occurs near the top of the exposure (Figure 3). It is not presently known which of the several glacial tills in the area is represented at this exposure.



Figure 2. Glacial striations on Pennsylvanian limestones in a stream bed, approximately four miles east of Lamoni. Red arrows indicate direction of glacial movement.



Figure 3. White, ash-like band associated with calcareous concretions in Pleistocene till overlying glaciallystriated Pennsylvanian limestone in Figure 2, approximately four miles east of Lamoni.



Figure 4. "Aftonian gravel" at Thayer Quarry, Union County

We were unable to examine the Pleistocene sediments exposed at the Decatur City Quarry, but we hopefully will be able to do so on the field trip. The Thayer Quarry displays a nicely exposed Pleistocene succession that includes glacial till and a prominent sand-gravel unit (Figure 4). Unfortunately, the main exposure is too dangerous to examine up-close (top of high wall). However, the sand-gravel unit can be seen above Pennsylvanian bedrock (apparently incised to a lower level) in a more easily accessible part of the quarry. This sand-gravel unit is well represented in the Afton-Thayer area of Union County where it historically has been termed the "Aftonian gravel." This sand and gravel unit has produced a number of vertebrate fossils in the area (especially teeth) including mammoth, mastodon, horse, and camel (see summary in Rhodes and Semken, 1986). A tooth from a three-toed horse, apparently

Guidebook 86

reworked by Miocene deposits, was also found in the Thayer area (ibid.). Bison is absent from the fauna, supporting an Irvingtonian age (early to mid Pleistocene). The "Aftonian gravels" have been interpreted by most workers to represent interglacial fluvial deposits, coincident with the "Aftonian" paleosol in the non-gravel-bearing till succession (e.g., Calvin, 1909). However, other workers have suggested that the "Aftonian gravels" represent intra-till deposits interstratified within the so-called "Nebraskan" till (e.g., Kay and Miller, 1941). Cleary, further study is warranted.

The only part of the Quaternary succession in the field trip area that seems well constrained and noncontroversial is the extensive deposit of wind-blown loess that blankets the older Pleistocene deposits. This is the Peoria Loess, whose wind-deposited silt was sourced from the Missouri River Valley between about 22,000 and 12,500 years ago.

REFERENCES

- Boellstorff, J., 1978, North American Pleistocene stages reconsidered in light of probable Pliocene-Pleistocene continental glaciation: Science, v. 202, p. 305-307.
- Calvin, S., 1909, Aftonian mammalian fauna: Bulletin Geological Society of America, v. 20, p. 341-356.
- Kay, G.F., and Miller, P.T., 1941, The Pleistocene gravels of Iowa: Iowa Geological Survey, Annual Report, v. 37, p. 1-232.
- Rhodes, R.S., and Semken, H.A., Jr., 1986, Quaternary biostratigraphy and paleoecology of fossil mammals from the Loess Hills region of western Iowa: Proceedings Iowa Academy of Science, v. 93, no. 3, p. 94-130.



Geological Society of Iowa 109 Trowbridge Hall Iowa City, Iowa 52242-1319

www.iowageology.org

